Fire in the Park!

33 years restoring and managing shortleaf pine natural communities

MISSOURI STATE PARKS

Bryant Creek State Park Acquired in 2017





Missouri's shortleaf

pine

Rx burns for at least 20 St. Joe 1990 years Taum Sauk 1991 JSI 1988 Baker 1993

Montauk 1999

2. • *...

Vissouri's shortleat he **Rx burns** spanning 32 ar years Hawn

Hawn State Park







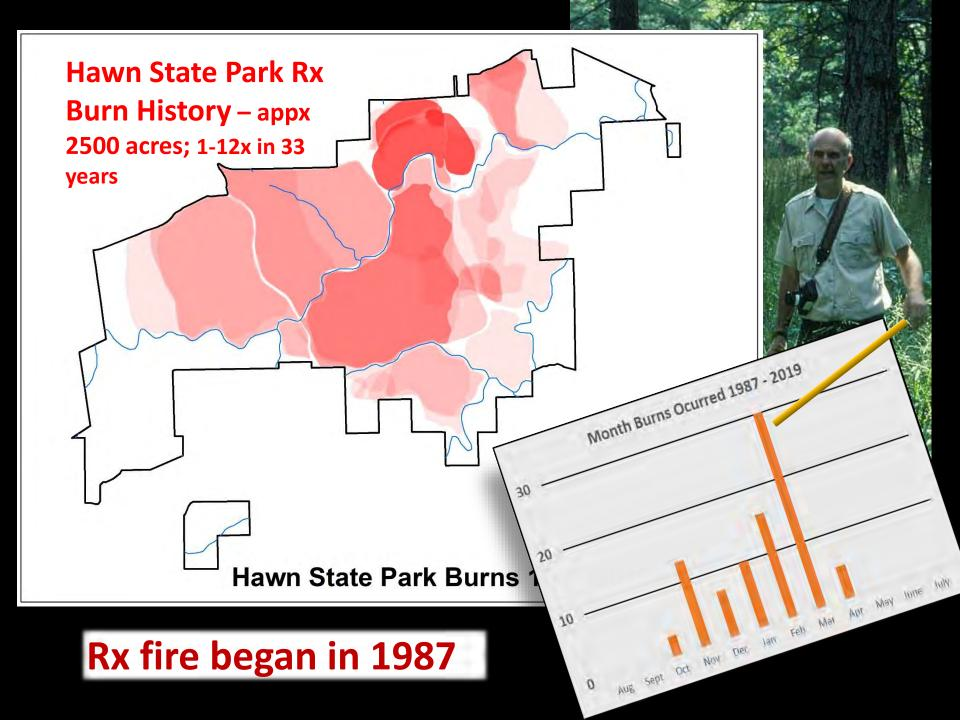


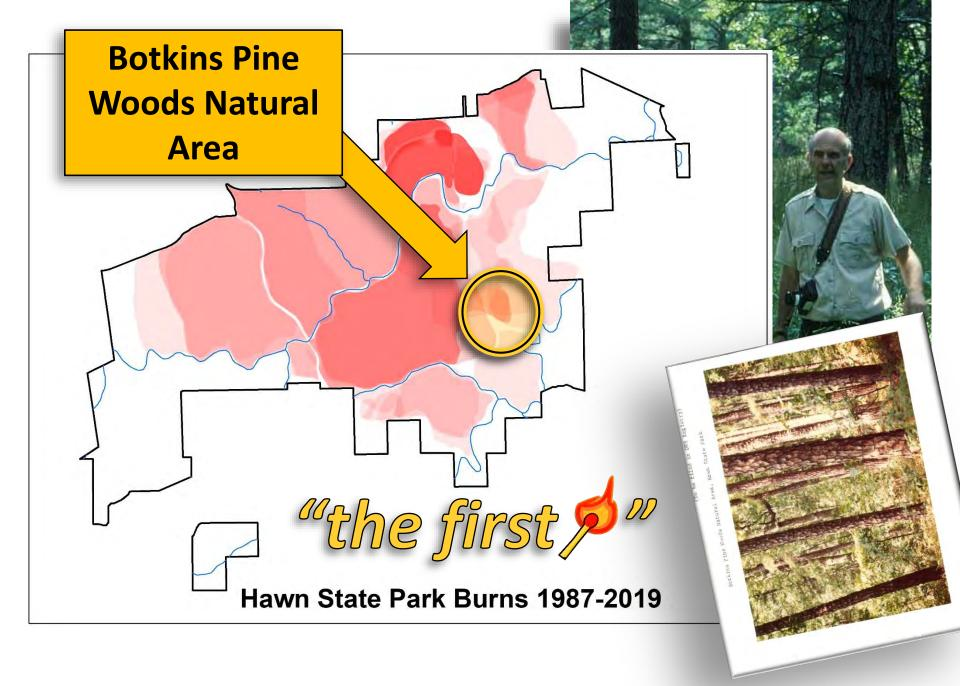
Hawn's Pines:

Native, plantation, old-field successional, & mowed stands









(To be filed in DNR Registry)

Botkins Pine Woods Natural Area, Hawn State Park



Botkins Pine Woods as photographed for its 1981 Missouri Natural Area Nomination (To be filed in DNR Registry)

Botkins Pine Woods Natural Area, Hawn State Park






Botkins Pine Woods, summer after first (2/87) prescribed burn

(To be filed in DNR Registry)

Botkins Pine Woods Natural Area, Hawn State Park



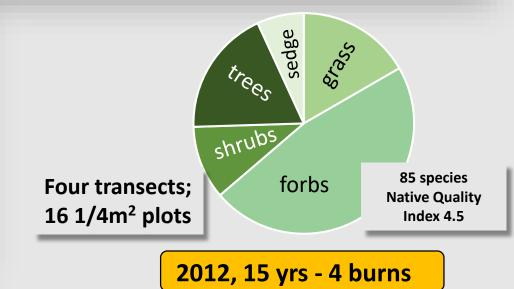
1981 before Rx burns



2010, 13 yrs & 3 more fires after first burn




Understory Plants - Relative Cover

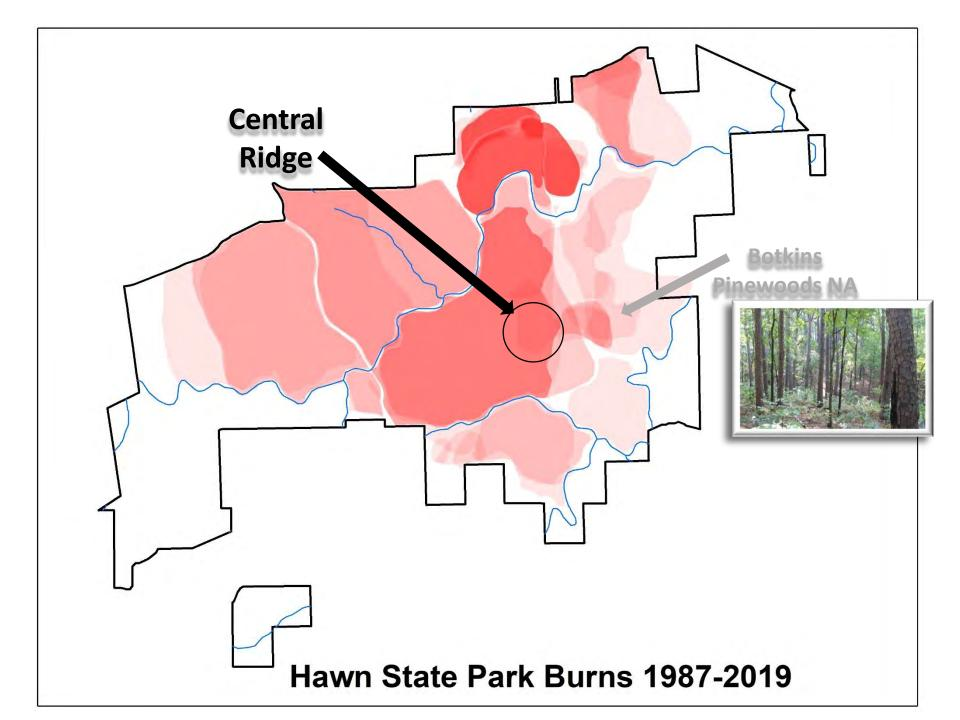


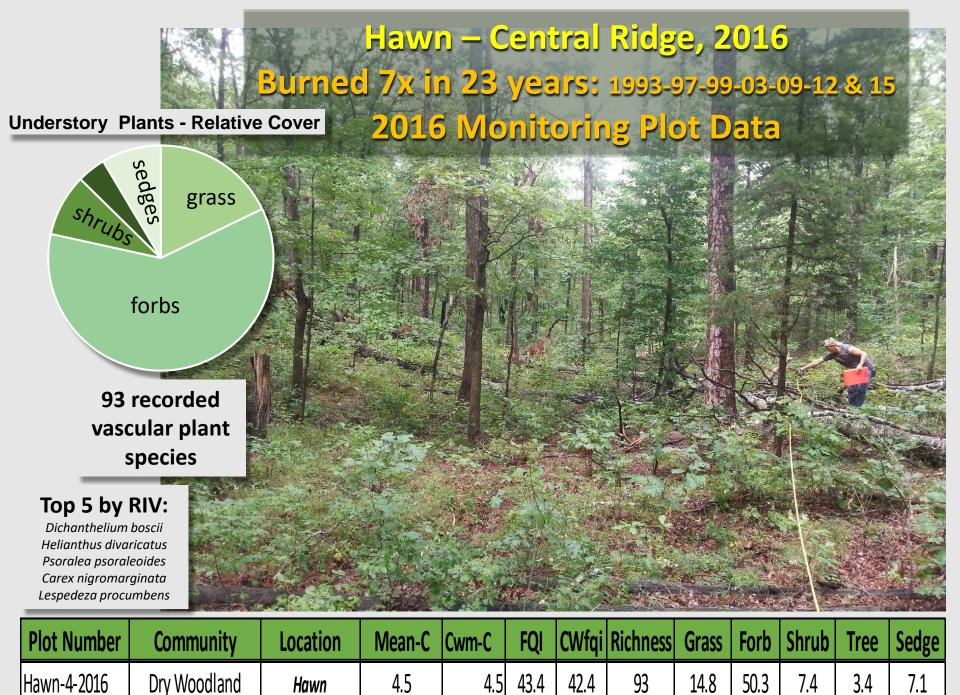
Botkins Pine Woods Natural Area September 2019

Burned five times in 33 years

... four growing seasons since the last fire





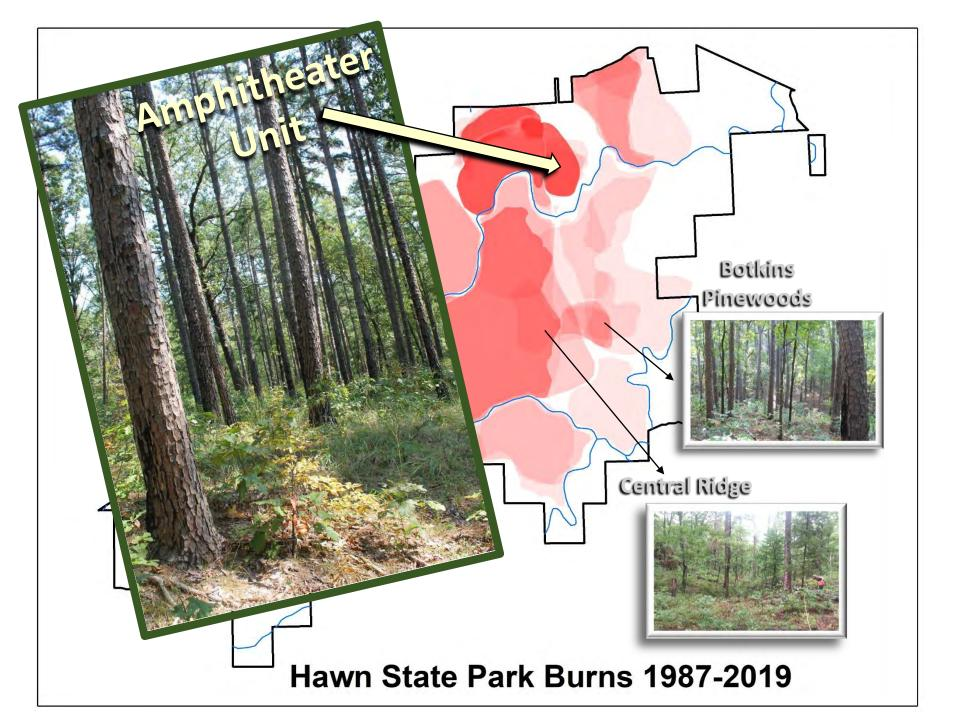


Central Ridge ...Two weeks ago






7 burns in 26 years 2019











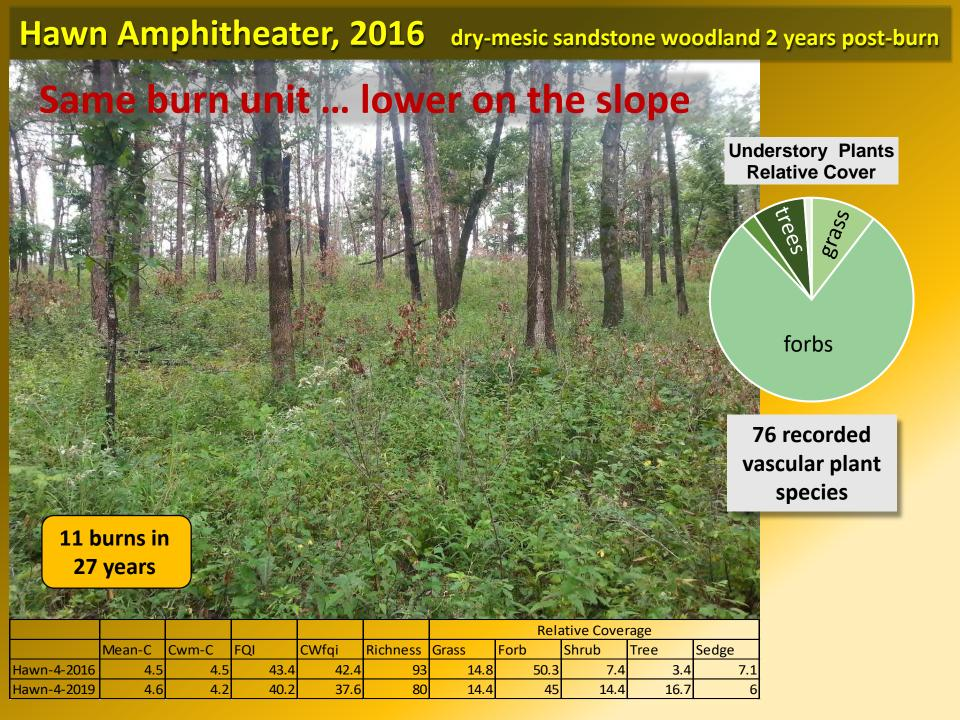


11 burns in 29 years

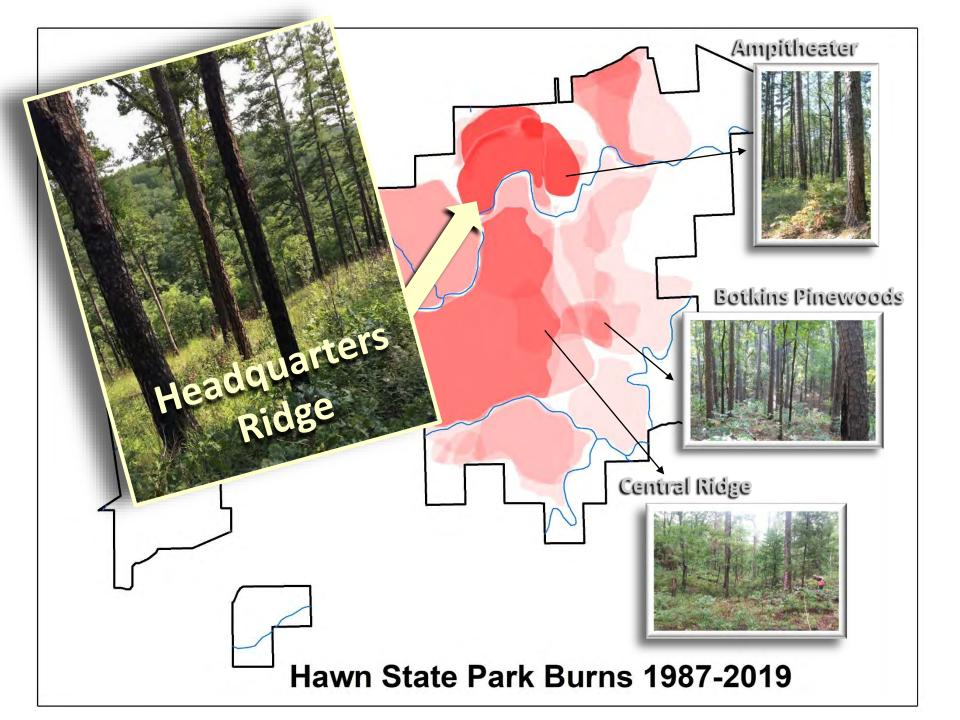


Hawn Ampitheater, 2016 dry sandstone woodland 2 years post-burn











Headquarters Ridge





Headquarters Ridge



Headquarters_Ridge.

Sept. 2018 12 burns in 29 years

Headquarters Ridge

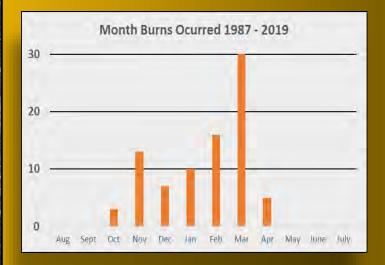


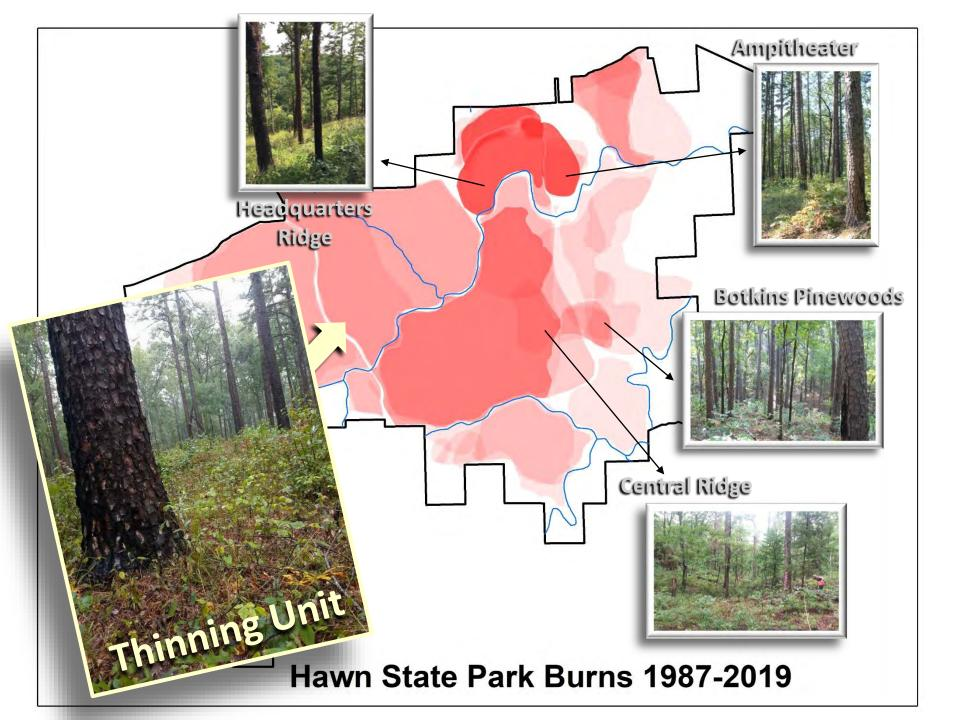
Hawn State Park Fire (only) Management



Areas, 1987-2019

- Fire only
- 20 to 33 year fire regime
- Fire frequency averages once per 3-7 years
- Up to twelve burns on some units
- Response relates to fire frequency, site factors and initial floral richness

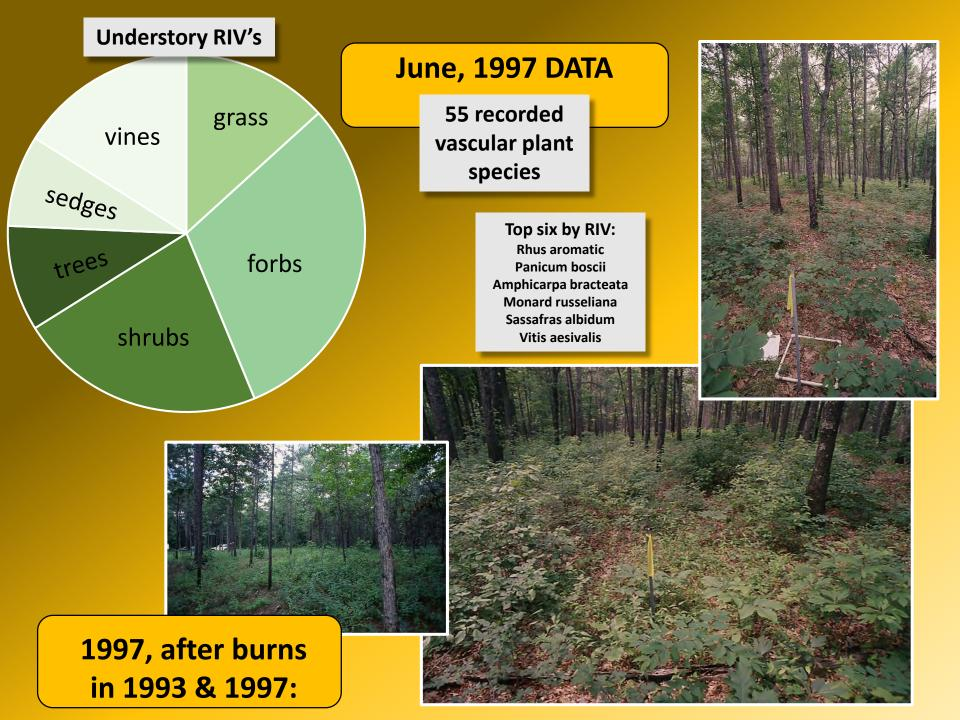






Hawn Park Rd East Thinning Unit







Hawn Park Road-East Thinned Unit

Twenty-five years, five burns later ...

1997 Two burns

years, two burns later ...

Sept 2019 Two years post-fire Five burns in 25 years





Hawn Park Road-East Thinned Unit

Sept 2019 Two years post-fire Five burns in 25 years

Dry-mesic woodland overview



Dry sandstone woodland ...

higher up the slope with gravelly, better drained soil

Hawn Park Road-East Thinned Unit





Did the thinning help?




Hawn Park Rd East Thinning Unit

Did the thinning help?

1993





Two weeks ago ... 5 burns and 25 years later

Hawn Park Road-East UN-Thinned Unit

Dry-mesic sandstone woodland





Hawn Park Road-East Burn Unit Dry sandstone woodland







September, 2019 Same fire history Same soil & contour after 25 years and five burns

Not Thinned





St. Joe State Park

Same burn unit, different thinning dates Eight burns 1993-2002

Last week ... Nine burns/nineteen years after thinning began




St. Joe State Park

Same burn unit, different thinning dates Eight burns 1993-2002



Pine regeneration?




Pine regeneration?



Johnson's Shut-Ins State Park Two Rx burns

Two Rx burns since the 2009 Derecho



years of "Fire in the Parks"

